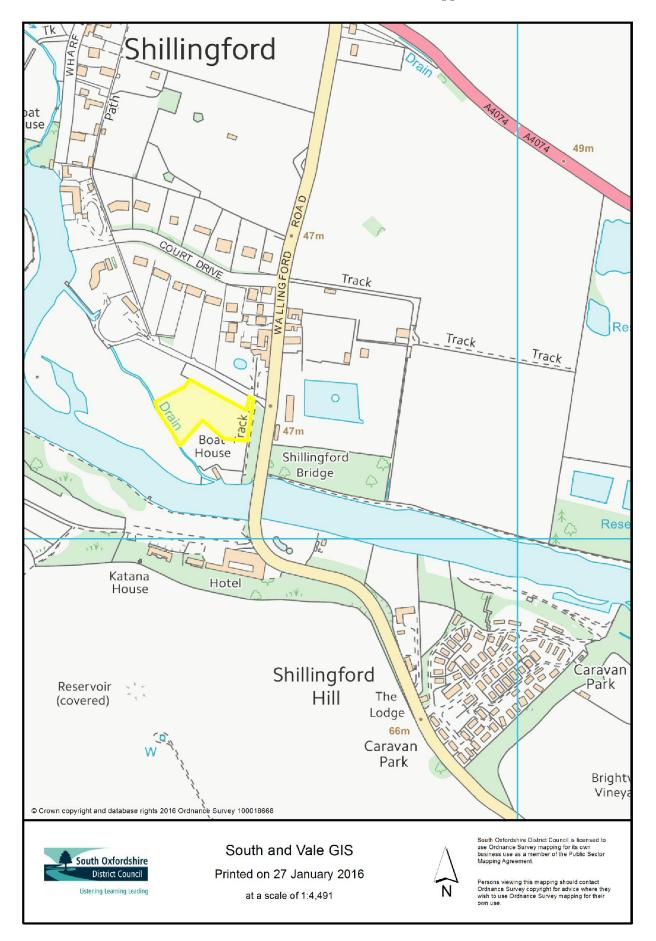
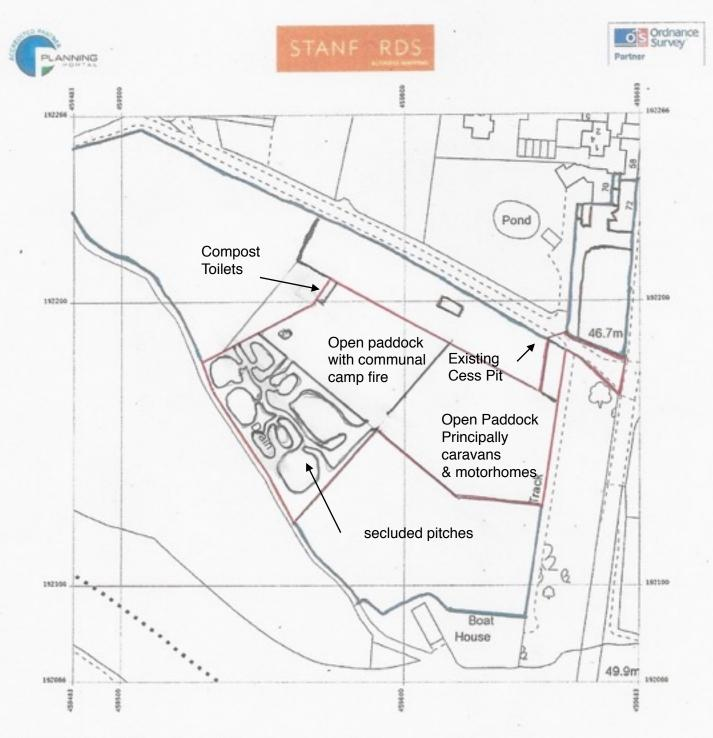
Agenda Item 10

Appendix 1




Appendix 2



Produced 10 Apr 2014 from the Ordnance Survey National Geographic Database and incorporating surveyed revision available at this date. Reproduction in whole or part is prohibited without the prior permission of Ordnance Survey. © Crown Copyright 2014.

Ordnance Survey and the OS Symbol are registered trademarks of Ordnance Survey, the national mapping agency of Great Britain.

The representation of a road, track or path is no evidence of a right of way. The representation of leatures as lines is no evidence of a property boundary.



Centre coordinates: 459583 192166

Block Plan_001 REV B 2016_01_27

PLAN SHOWING POSITION OF BRIDGE HOUSE EAMPING SITE.



